

Monmouthshire Replacement Local Development Plan

2018-2033

Proposals Plan Inset Maps

October 2024



Key

Development: General

Monmouthshire County Boundary

Settlement Boundaries

Green Infrastructure, Landscape & Nature Recovery

Bannau Brycheiniog National Park LC3

Blaenavon Industrial Landscape
World Heritage Site LC2

Wye Valley Natural Landscape (AONB) LC4

Green Wedge GW1

Placemaking & Design

Conservation Areas HE1

Residential Allocations

Strategic Sites HA1-4

Mixed Use Sites HA1-3, 9

Primary Settlement Sites HA1-9

Secondary Settlement Sites HA10-12

Main Rural Settlement Sites HA13-18

Gypsy And Traveller Sites S9

Employment & Economy

Protected Employment Sites EA2

///

Identified Industrial and Business Sites EA1

Waste

Identified Potential Waste Management Sites W3

Minerals

Minerals Safeguarding - Limestone M2

Minerals Safeguarding -Sand and Gravel M2

Minerals Safeguarding Limestone Quarry Buffer Zone M3

Climate Change

Solar Sites CC2

Retail & Commercial Centres

Central Shopping and Commercial
Areas RC1

Primary Shop Frontages RC2

Local Centres RC3

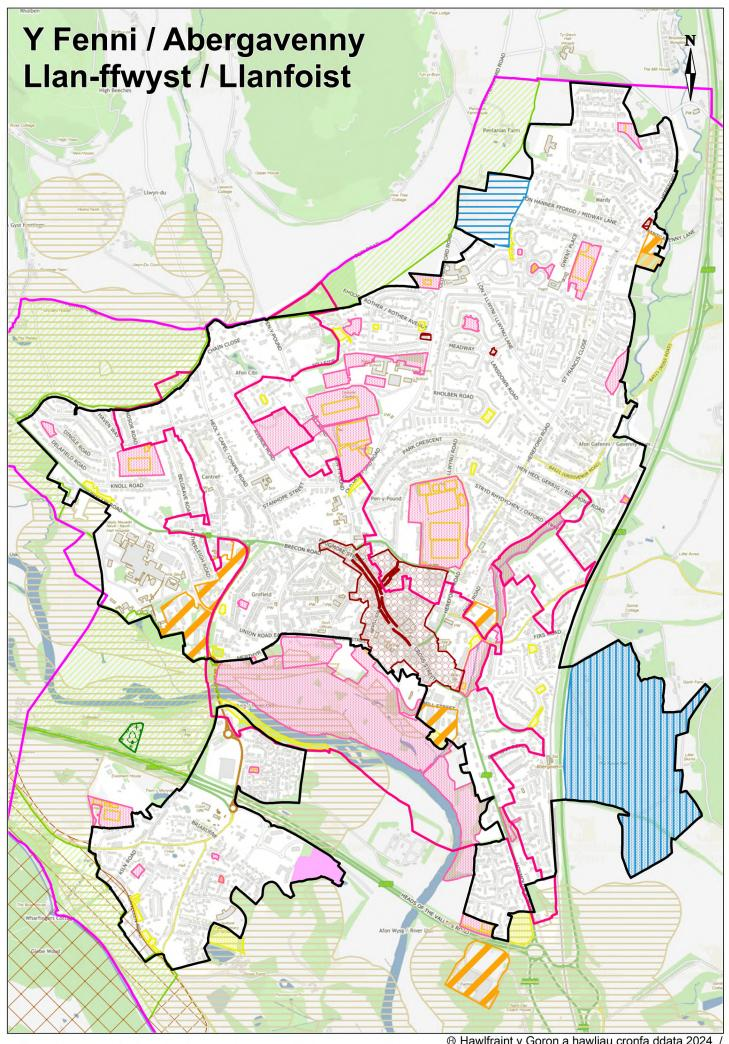
Neighbourhood Centres RC3

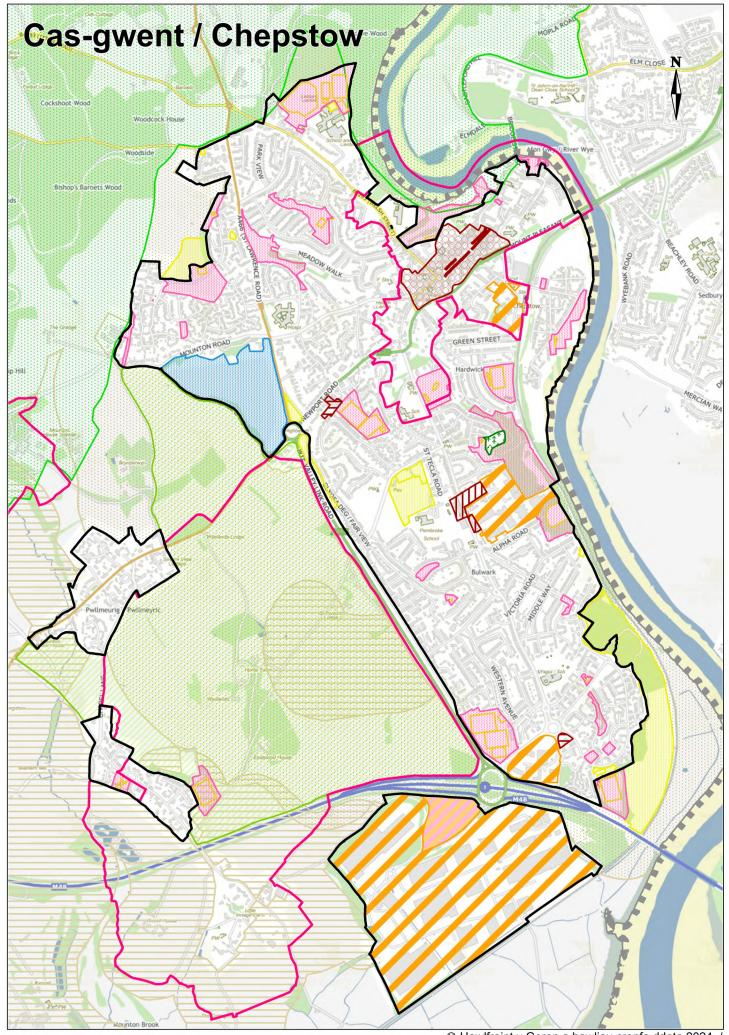
Community Infrastructure

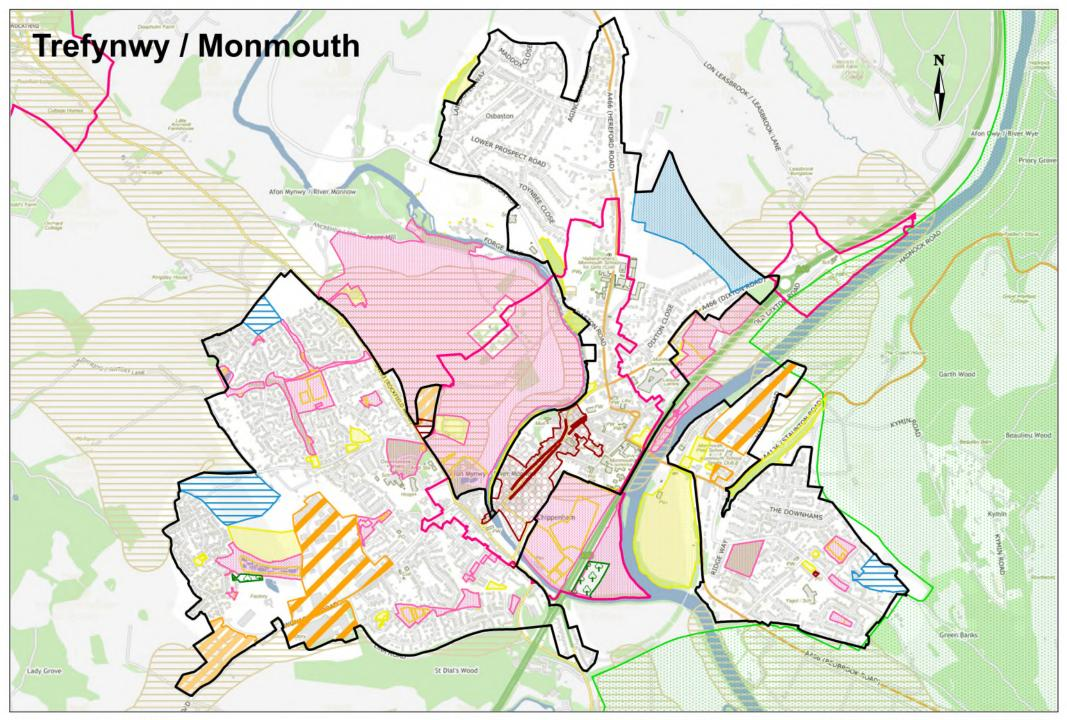
Areas of Amenity Importance CI4

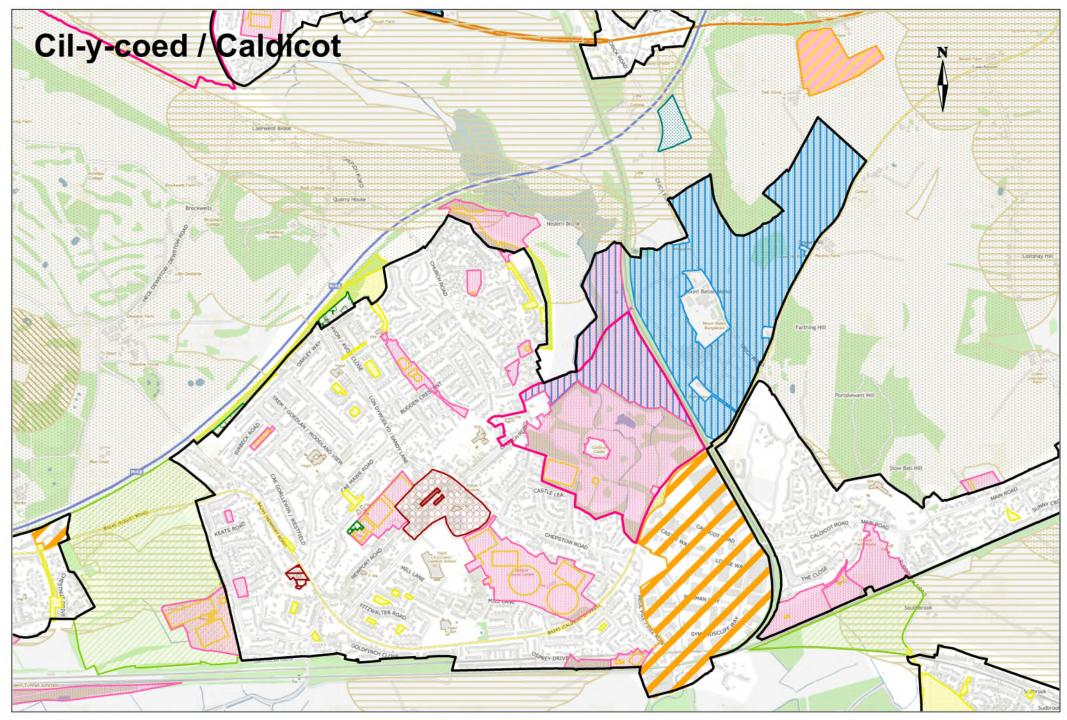
Open Space CI3

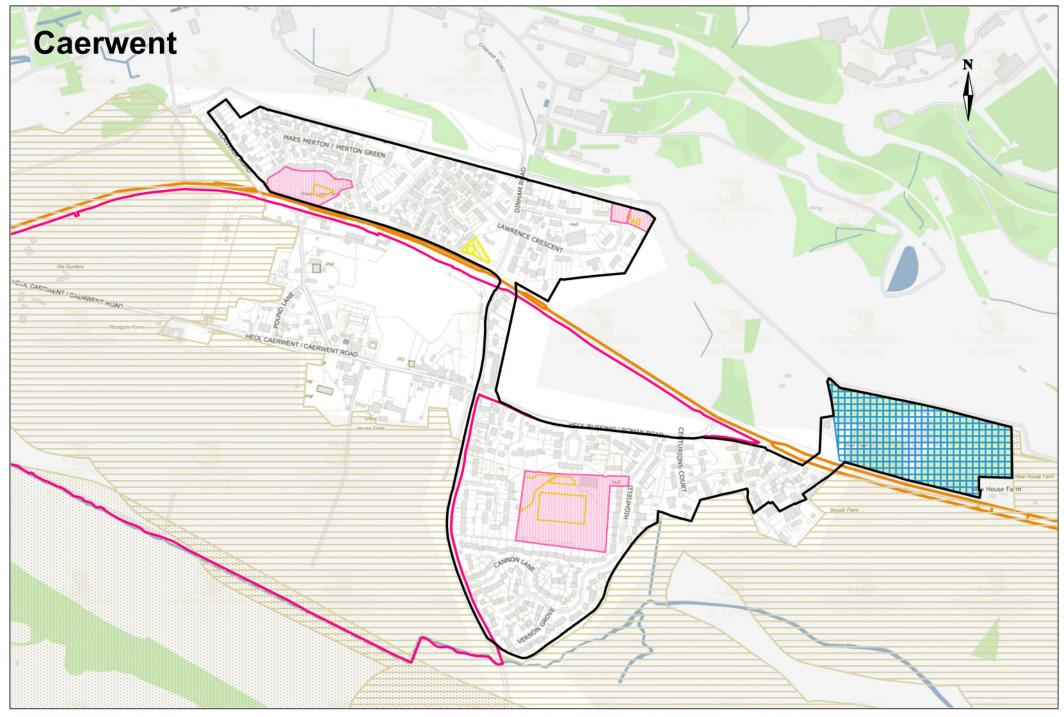
Allotments CI3

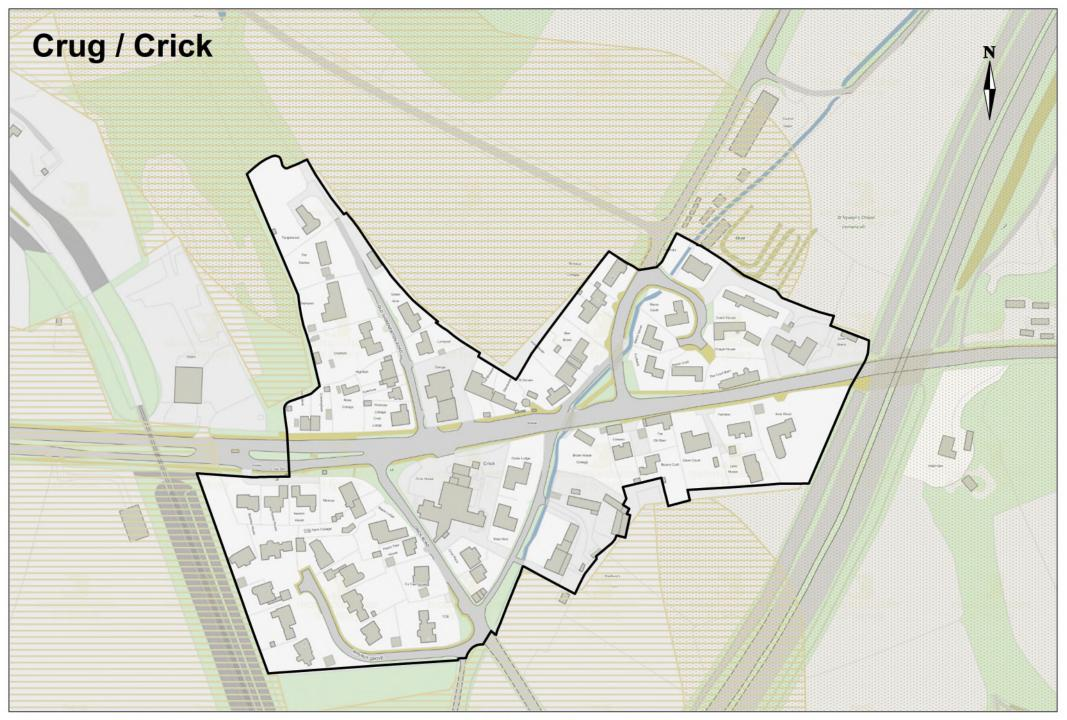


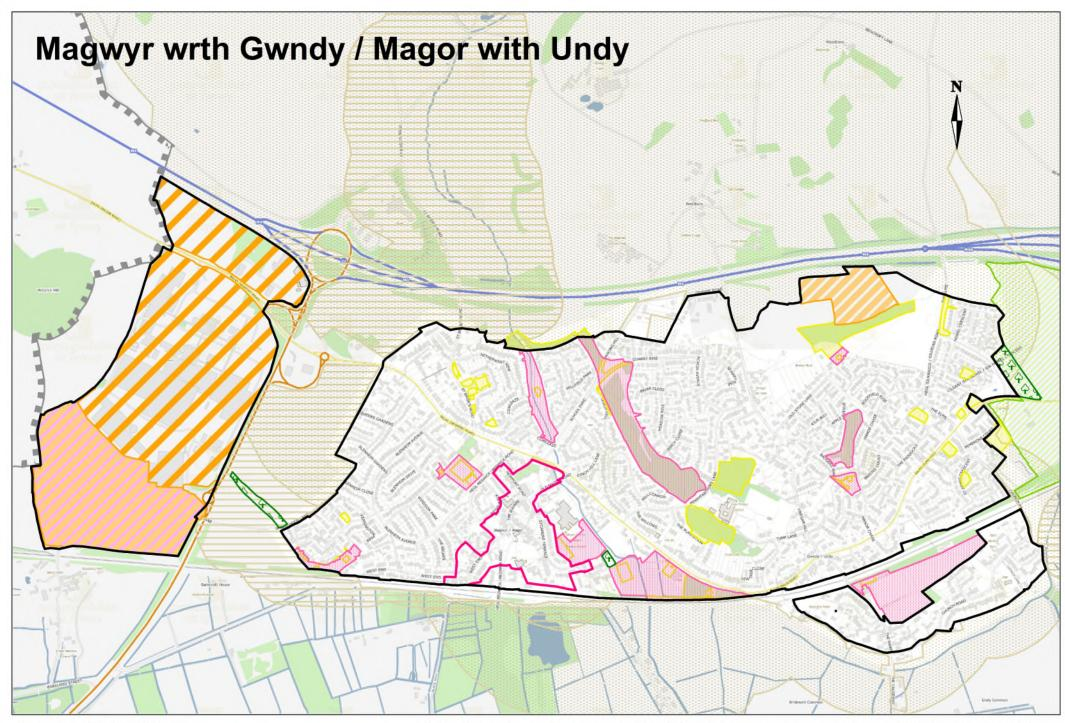


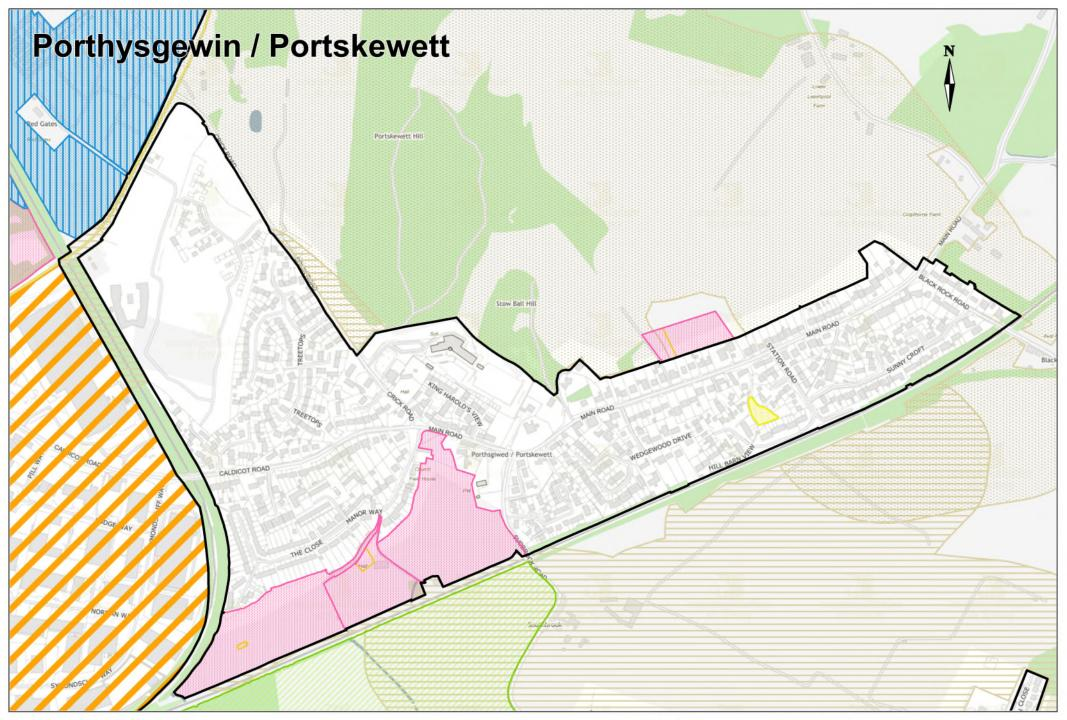


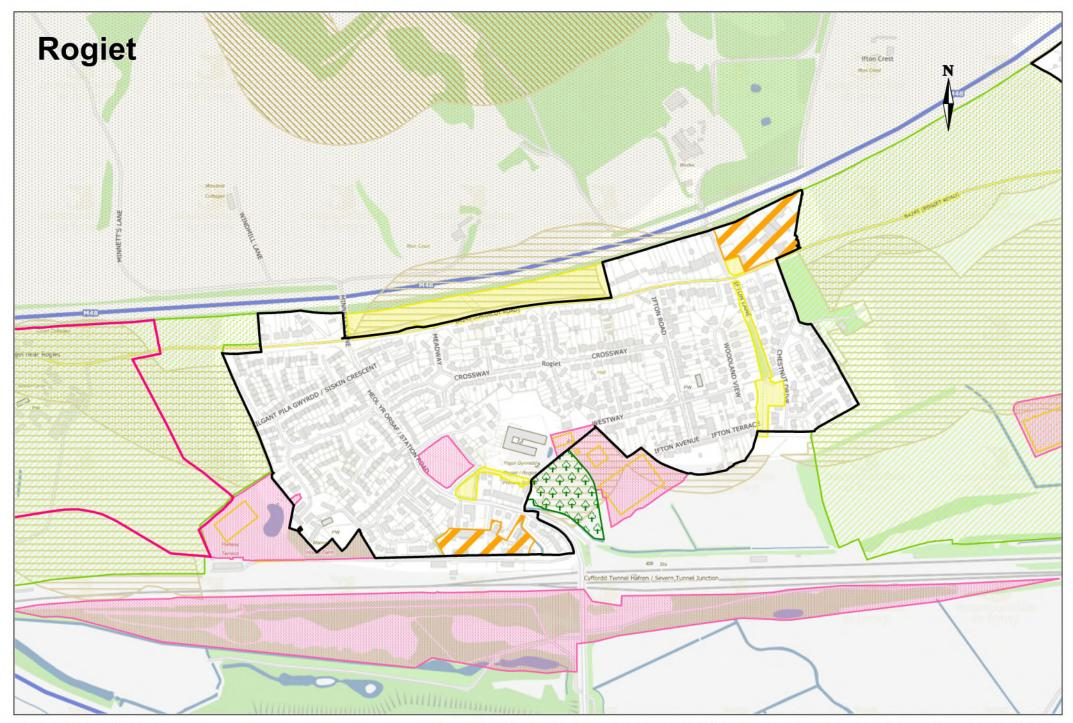


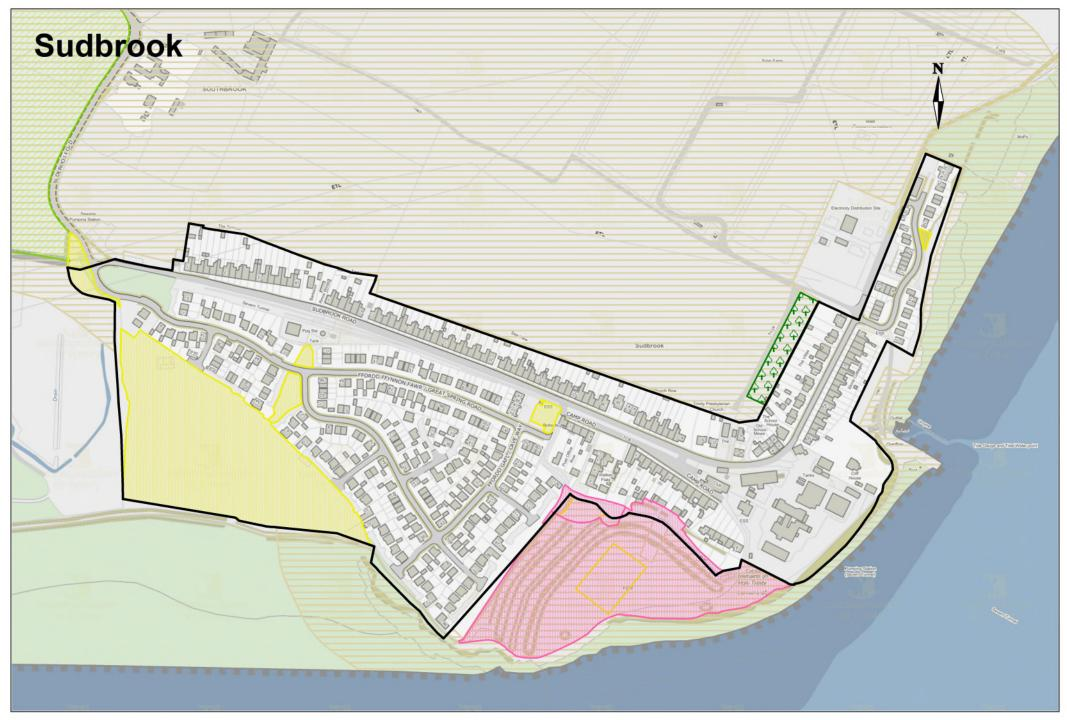


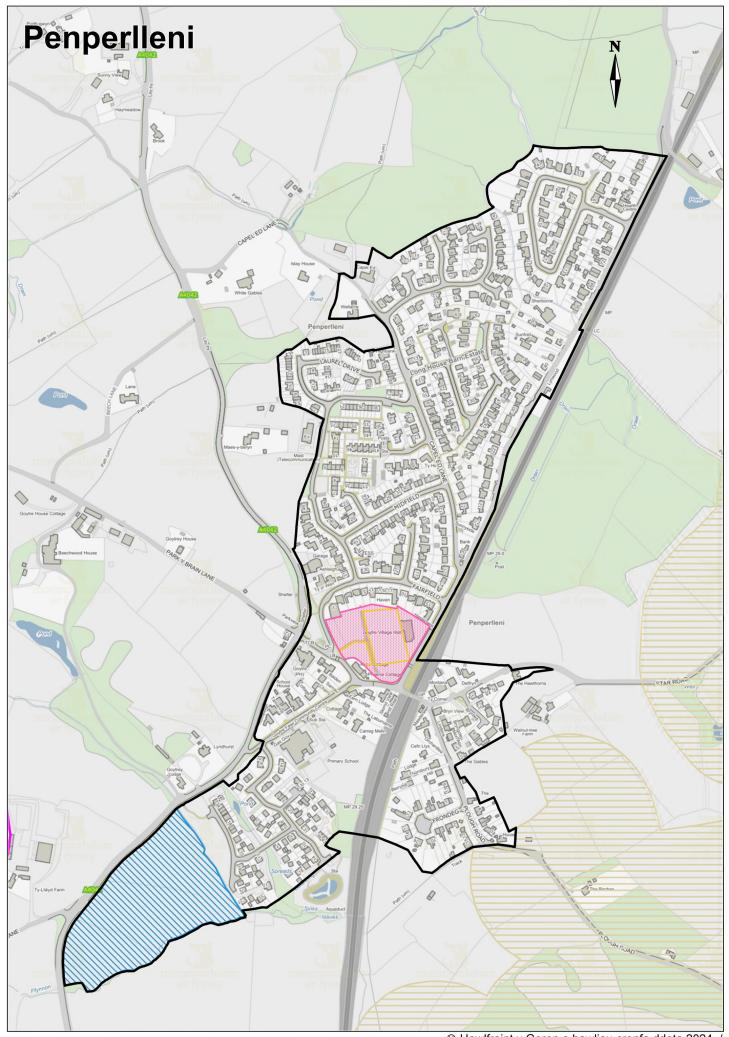




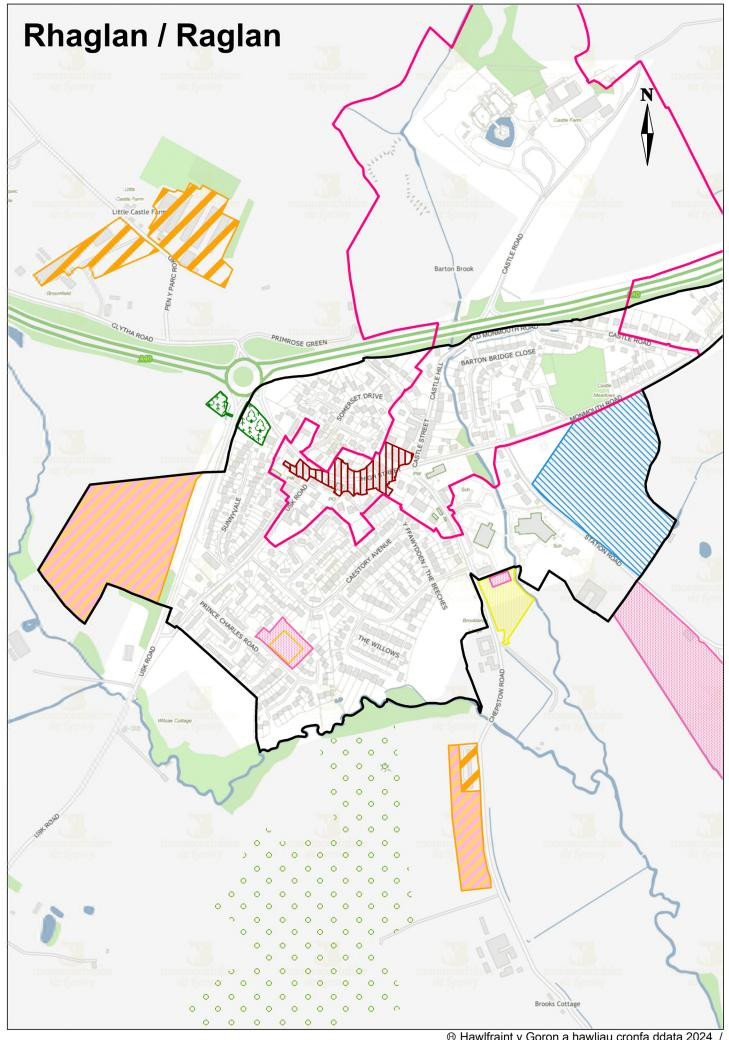


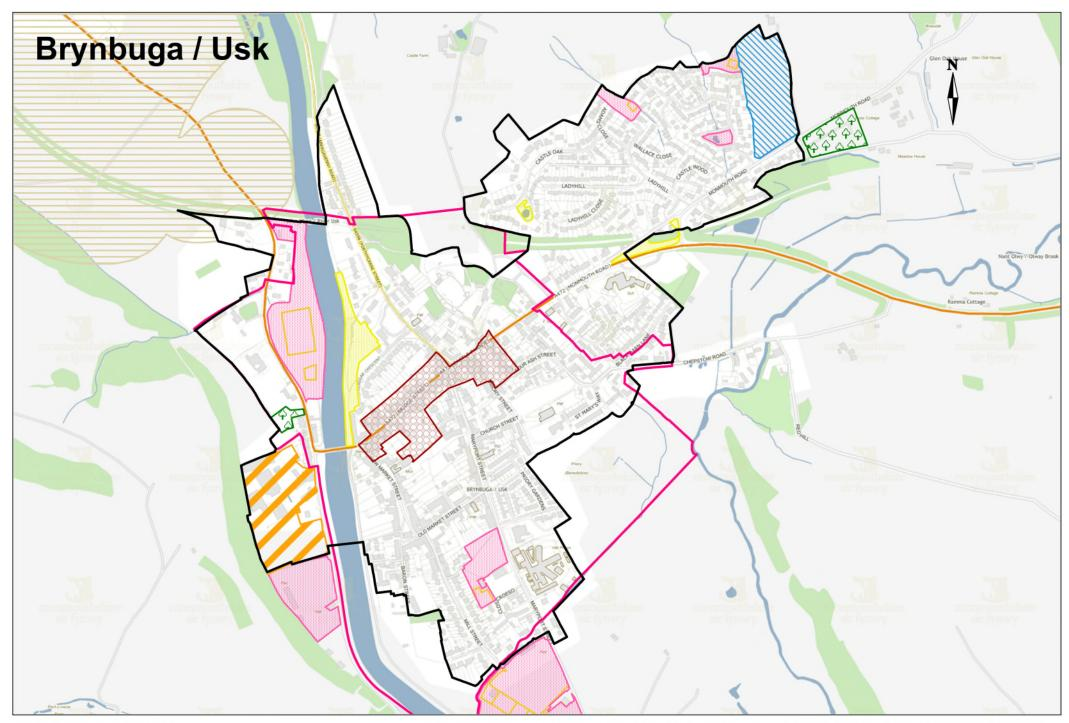


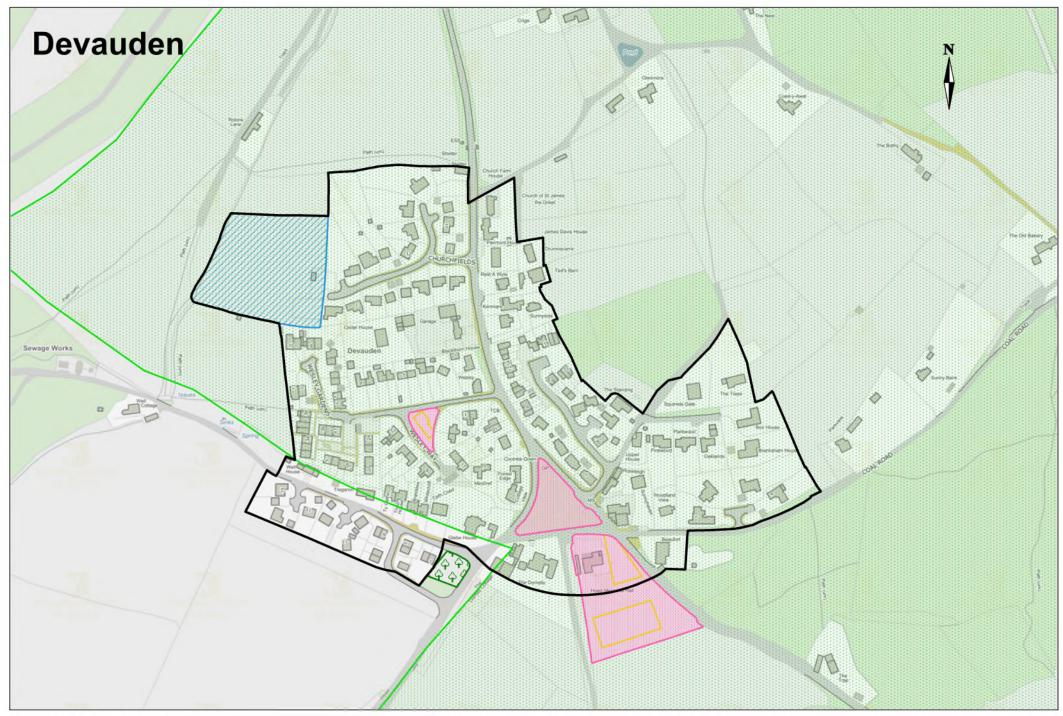




Hawlfraint y Goron a hawliau cronfa ddata 2024 /
 Crown copyright and database rights 2024 OS AC0000823719

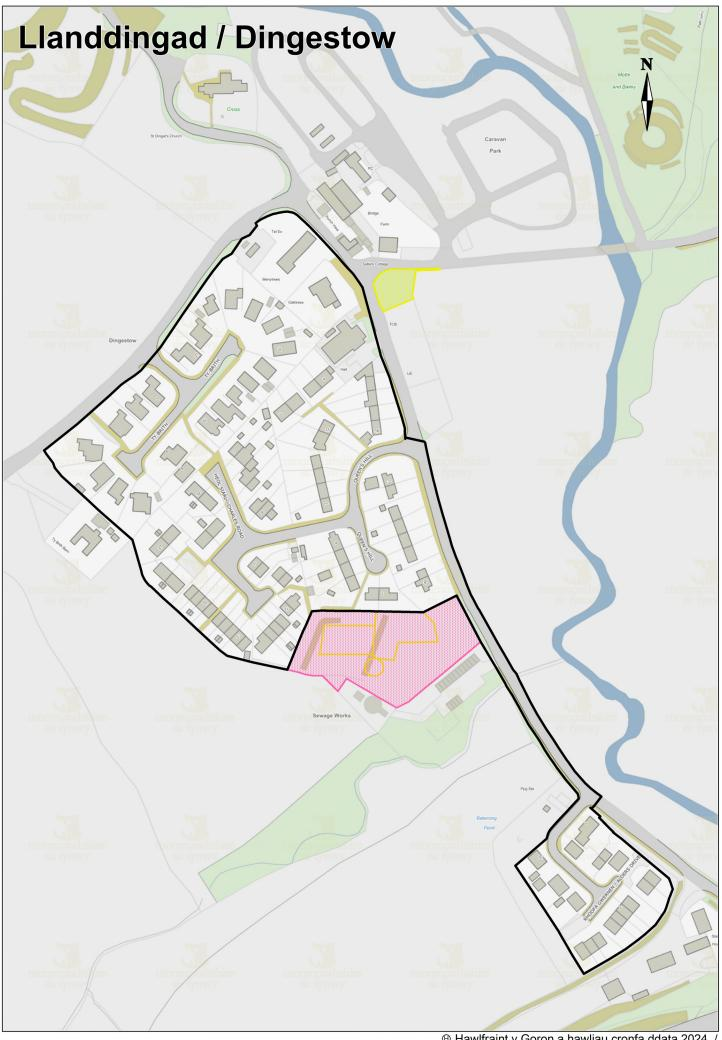


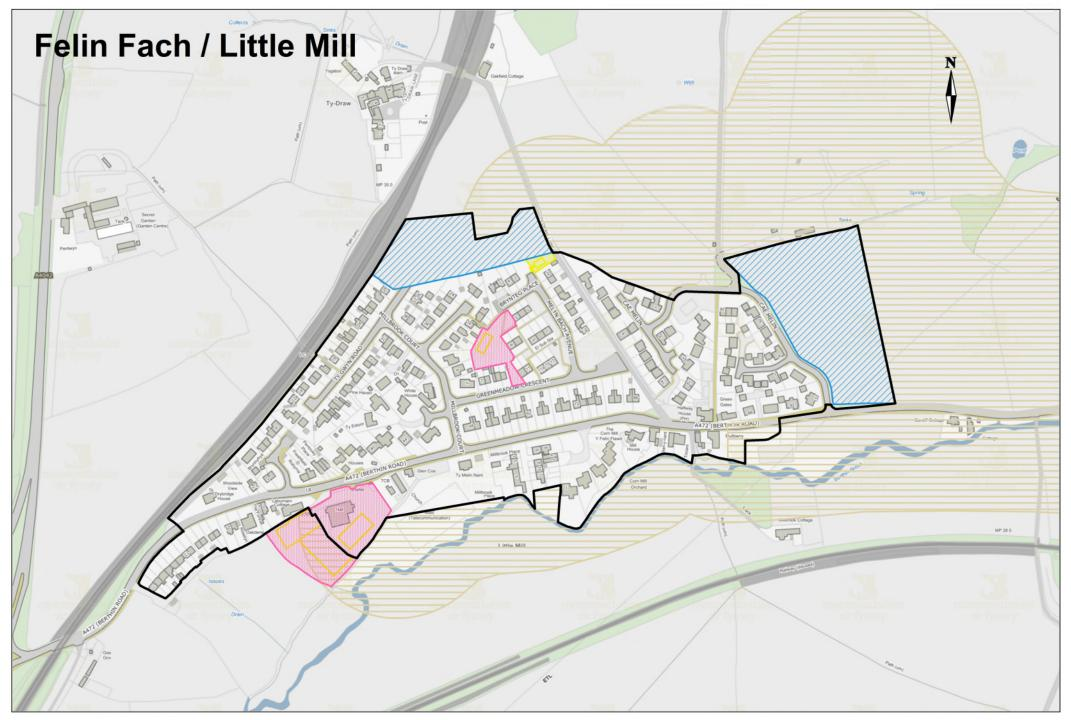


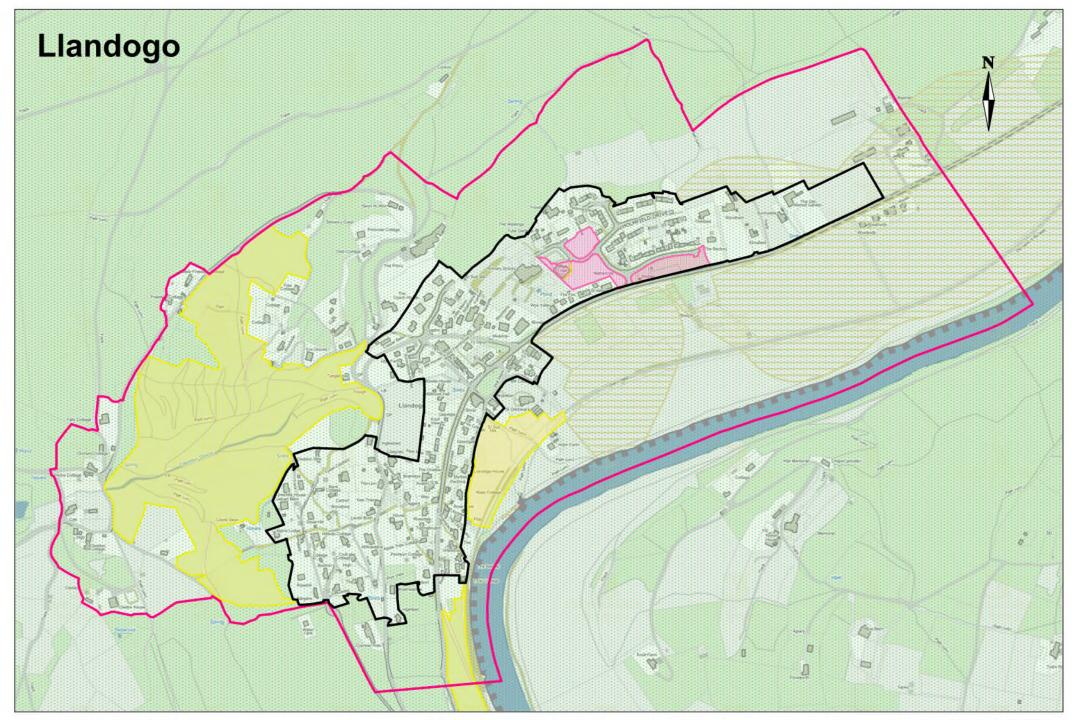


Nid wrth Raddfa / Not to scale

® Hawlfraint y Goron a hawliau cronfa ddata 2024 / © Crown copyright and database rights 2024 OS AC0000823719







Nid wrth Raddfa / Not to scale

